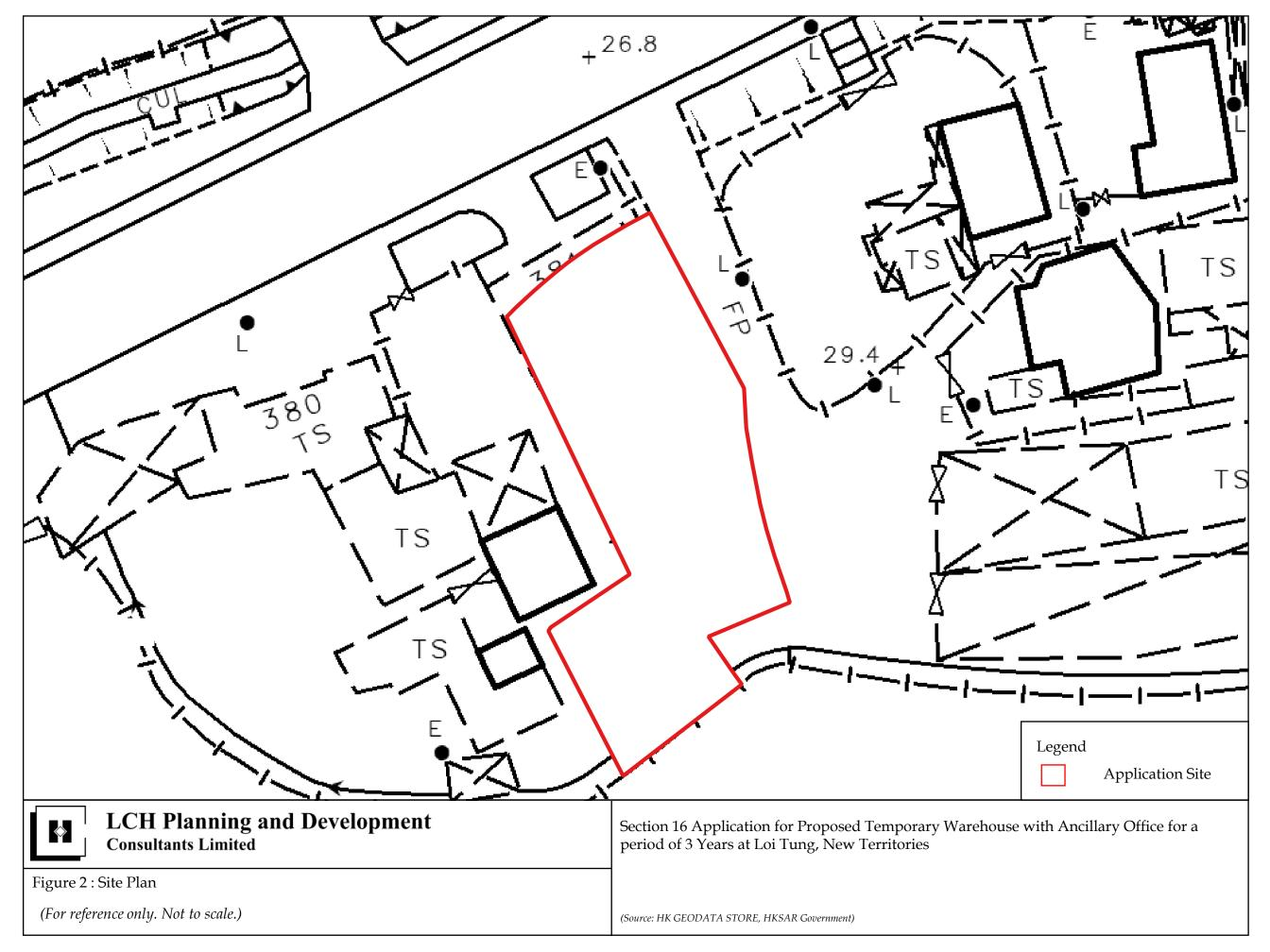


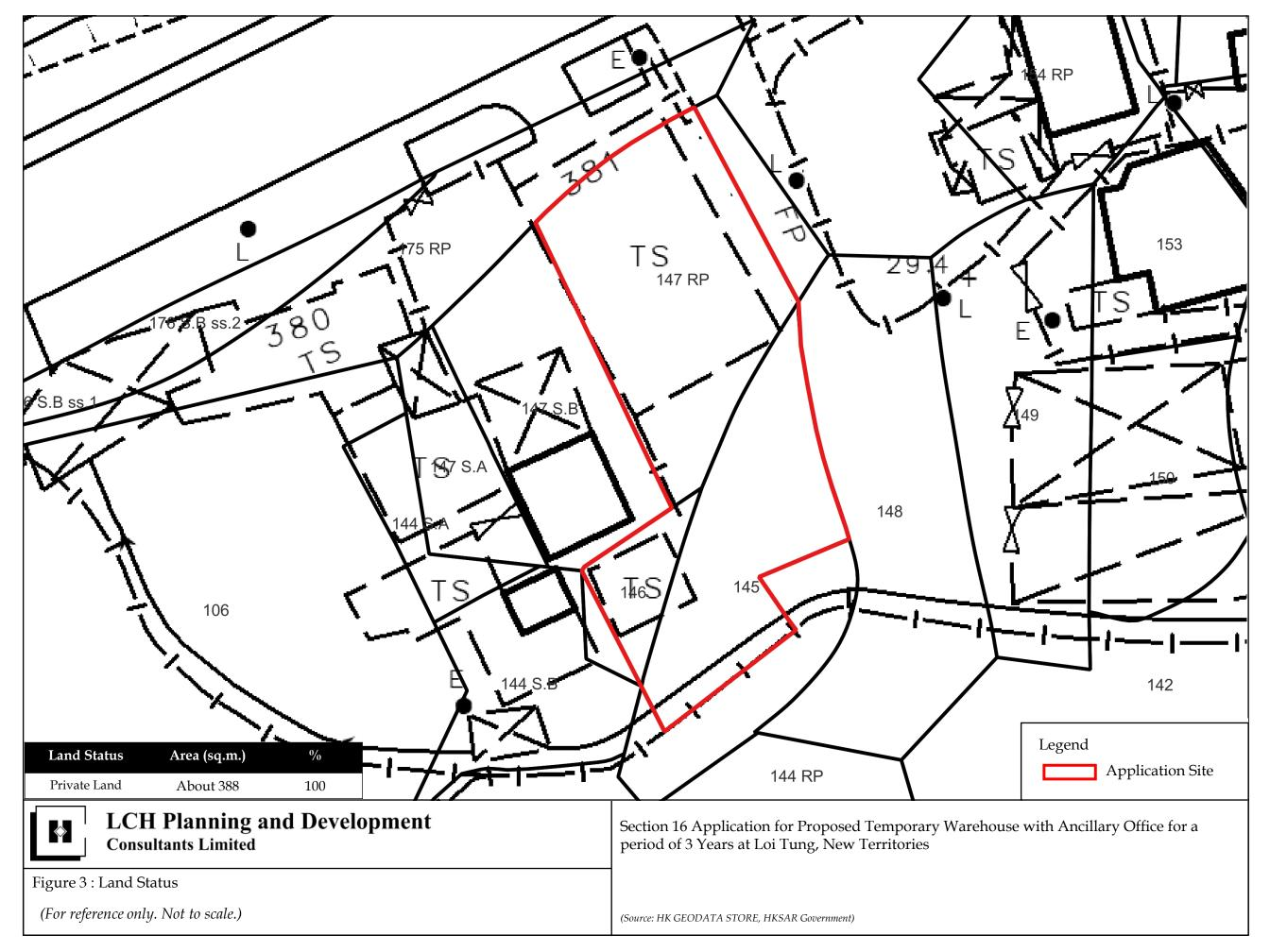
Section 16 Application for Proposed Temporary Warehouse with Ancillary Office for a period of 3 Years at Loi Tung, New Territories

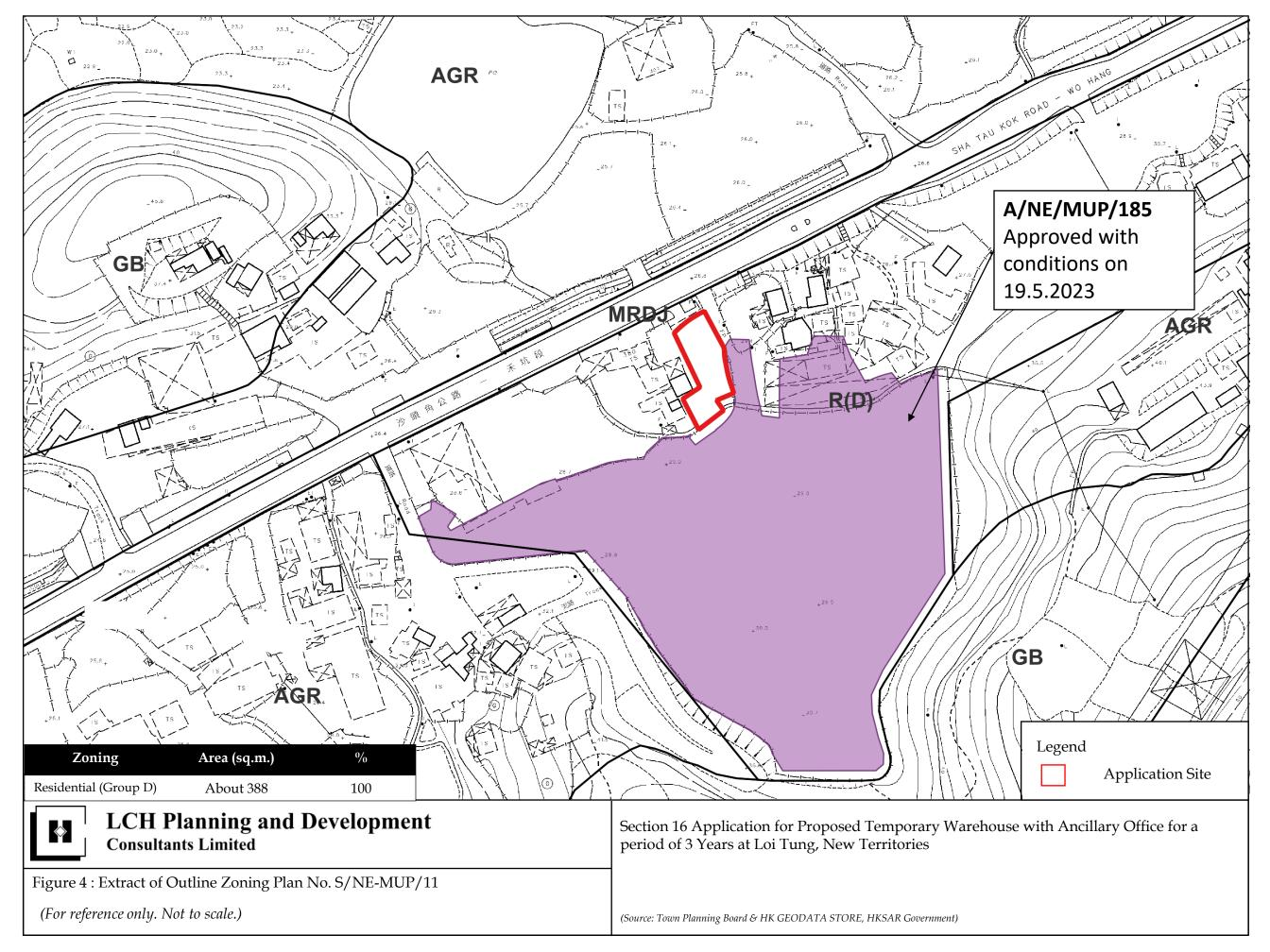
Figure 1 : Location Plan


 \diamond

(For reference only. Not to scale.)











Annex 1 : Aerial Photos

(Extracted based on Aerial Photo no. A23075 taken on 12.10.1990 by Lands Department)

Section 16 Application for Proposed Temporary Warehouse with Ancillary Office for a period of 3 Years at Loi Tung, New Territories





Annex 1 : Aerial Photos

(Extracted based on Aerial Photo no. CN07711 taken on 30.6.1994 by Lands Department)

Section 16 Application for Proposed Temporary Warehouse with Ancillary Office for a period of 3 Years at Loi Tung, New Territories






Annex 1 : Aerial Photos

(Extracted based on Aerial Photo no. A51071 taken on 9.8.2000 by Lands Department)

Section 16 Application for Proposed Temporary Warehouse with Ancillary Office for a period of 3 Years at Loi Tung, New Territories





Annex 1 : Aerial Photos

 \diamond

Section 16 Application for Proposed Temporary Warehouse with Ancillary Office for a period of 3 Years at Loi Tung, New Territories

(Source: HK GEODATA STORE, HKSAR Government)

(Extracted based on Aerial Photo no. CW66108 taken on 25.10.2005 by Lands Department)

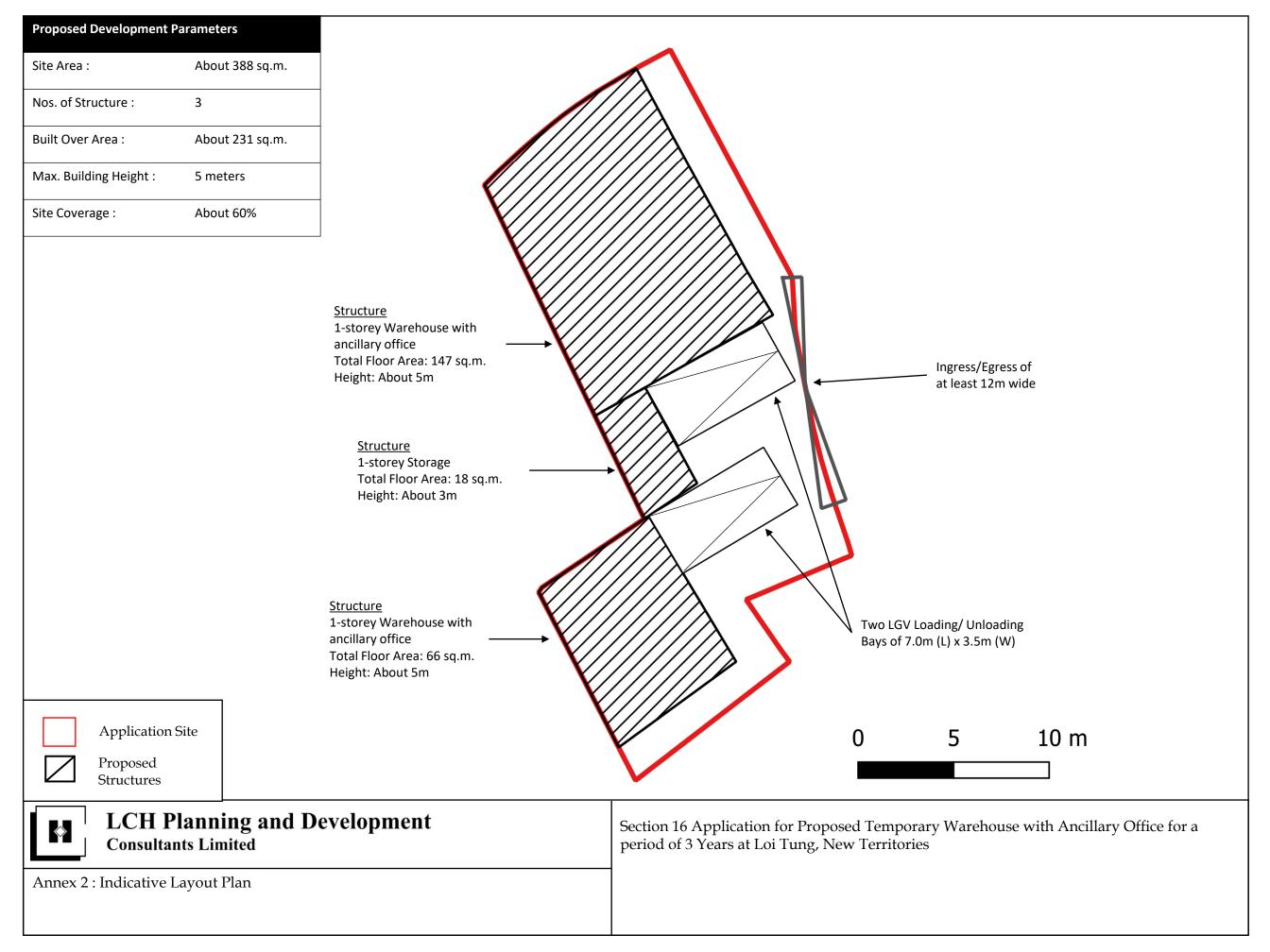


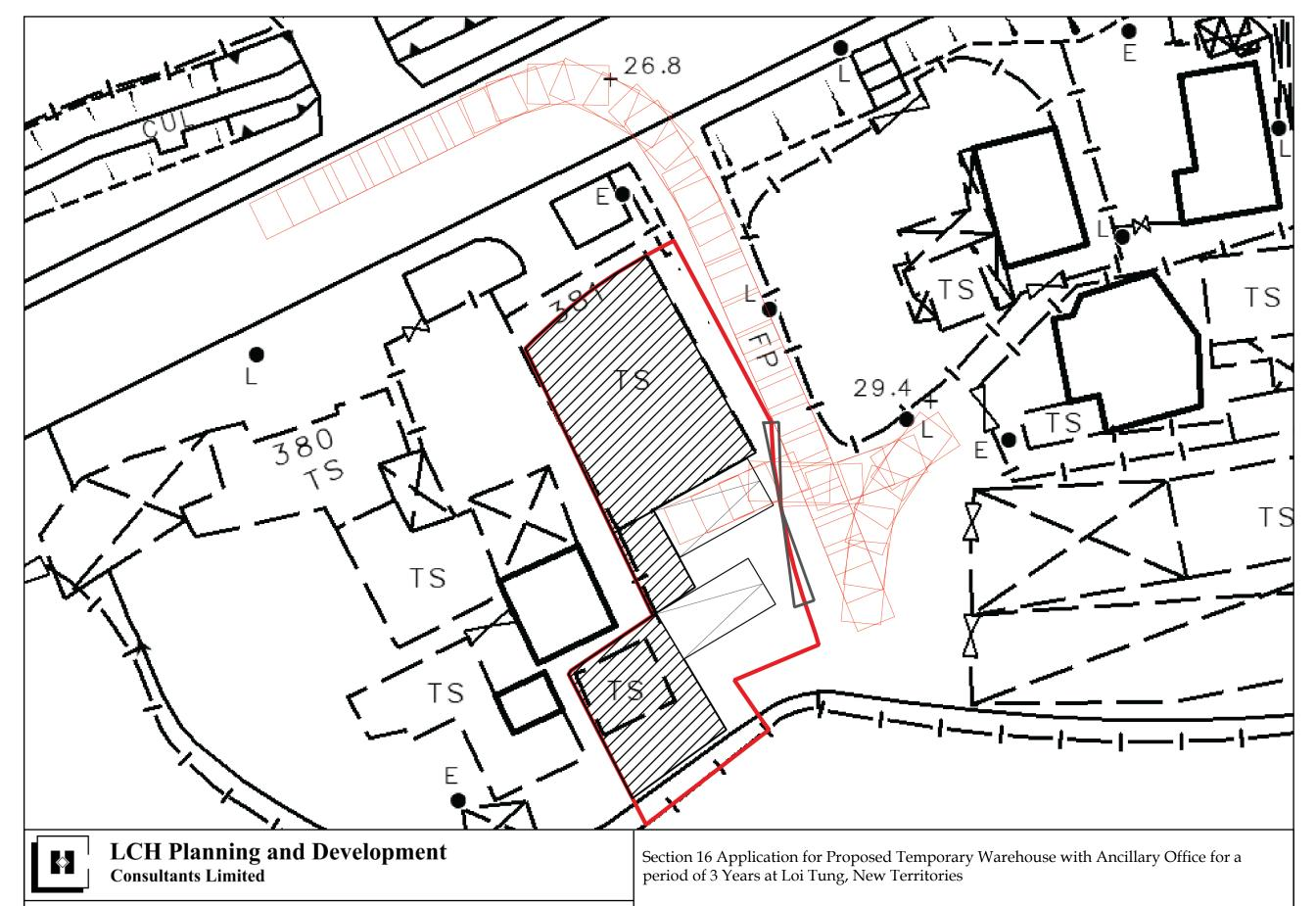


Annex 1 : Aerial Photos

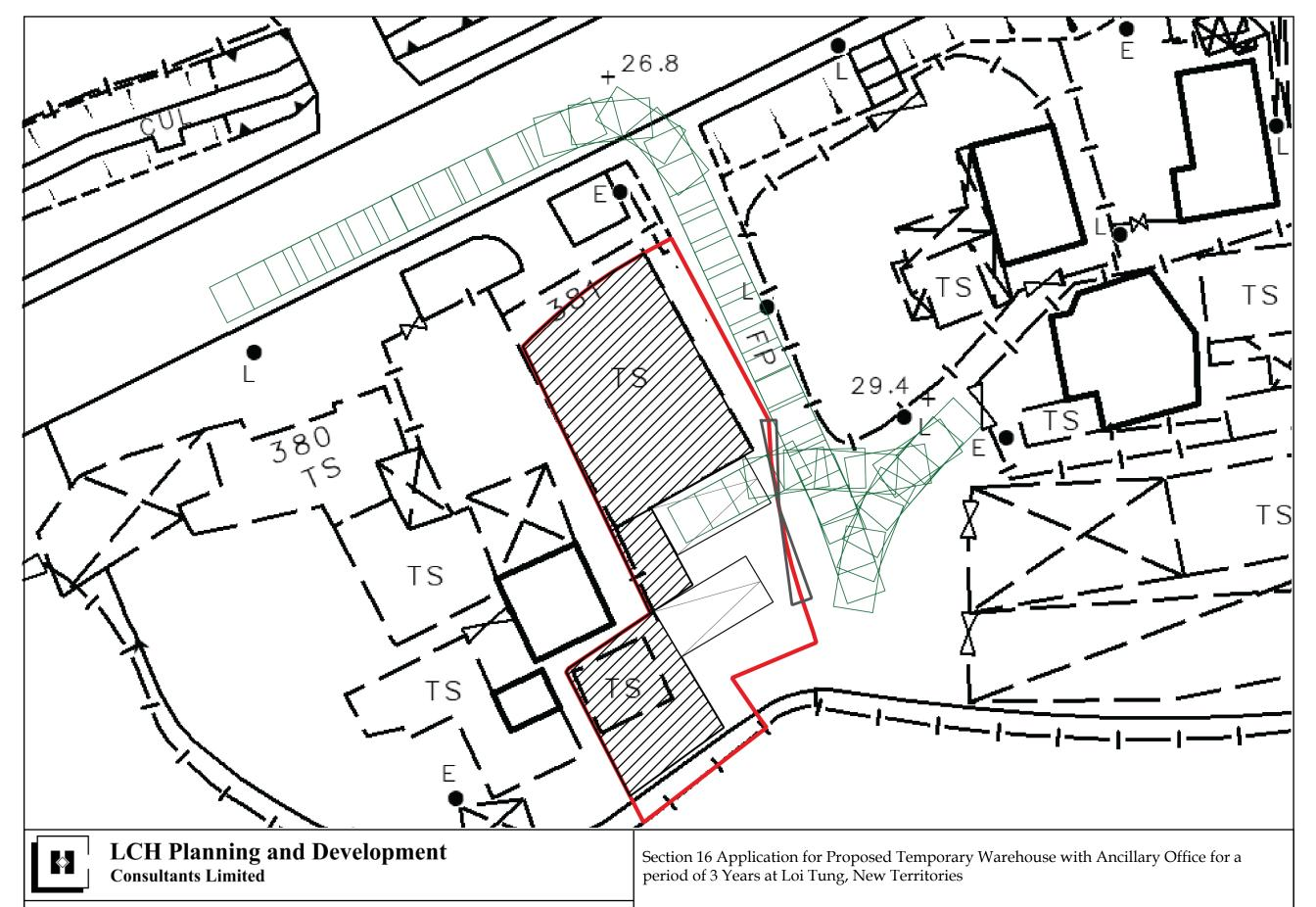
(Extracted based on Aerial Photo no. E184381C taken on 22.2.2023 by Lands Department)

Section 16 Application for Proposed Temporary Warehouse with Ancillary Office for a period of 3 Years at Loi Tung, New Territories





Annex 3 : Swept Path Analysis



Annex 3 : Swept Path Analysis