

Appendix 1

Location: DD 109 Lot 1325 (Part) and

1349 (Part)

OZP: S/YL-KTN/11 District: Kam Tin North Zoning: Agriculture

Date: 28 December 2024

Location 位置圖

擬議臨時貨倉(危險品倉庫除外)連附屬 設施(為期3年)及相關填土工程 Proposed Temporary Warehouse (excluding

Proposed Temporary Warehouse (excluding Dangerous Goods Godown) with Ancillary Facilities

for a Period of 3 Years and Associated Filling of Land

SCALE

1:1000

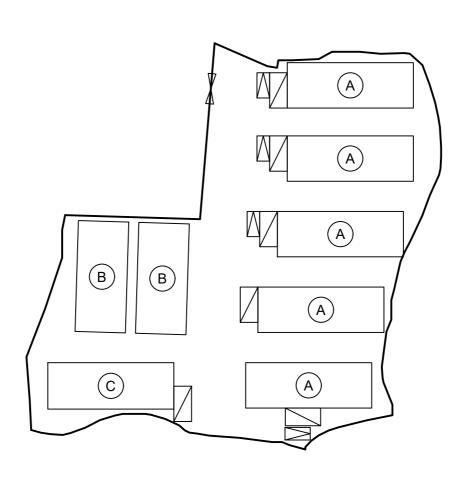
@A4

For Identification Only

Drawing No.:

Proposed Structures Details						
	Structures	Gross Floor Area (GFA)	Height (Not Exceeding)	No. of Storey	<u>Unit(s)</u>	
Α	Warehouse (Excluding D.G.G.) Ancillary Office	About 25m x 9m = 225 m ²	8m	1	5	
В	Warehouse (Excluding D.G.G.) Ancillary Office	About 22m x 10m = 220 m ²	8m	1	2	
С	Warehouse (Excluding D.G.G.) Ancillary Office	About 25m x 9.2m = 230 m ²	8m	1	1	
	Total	<u>About 1,795 m²</u>				
	Private Car Parking Space	5m x 2.5m			4	
	LGV L/UL Space	7m x 3.5m			6	





Legend:

Ingress/egress (Width: About 6m) \bowtie

Proposed Structures

Private Car Parking Space \triangleright

LGV L/UL Space Warehouse with Ancillary Office

Warehouse with Ancillary Office

Warehouse with Ancillary Office

Total Area: 4,370.1 m² (About) Covered Area: 1,795 m² (About)

Uncovered Area: 2,575.1 m² (About)

Non-Domestic GFA: 1,795 m² (About)

Nos. of Proposed Structures: 8

Appendix 2

Location: DD 109 Lot 1325 (Part)

DD 109 Lot 1349 (Part)

OZP: S/YL-KTN/11 District: Kam Tin North Zoning: Agriculture

Date: 30 December 2024

Proposed Layout Plan 擬議佈局平面圖

擬議臨時貨倉 (危險品倉庫除外)連附屬 設施(為期3年)及相關填土工程

Proposed Temporary Warehouse (excluding Dangerous Goods Godown) with Ancillary Facilities for a Period of 3 Years and Associated Filling of Land

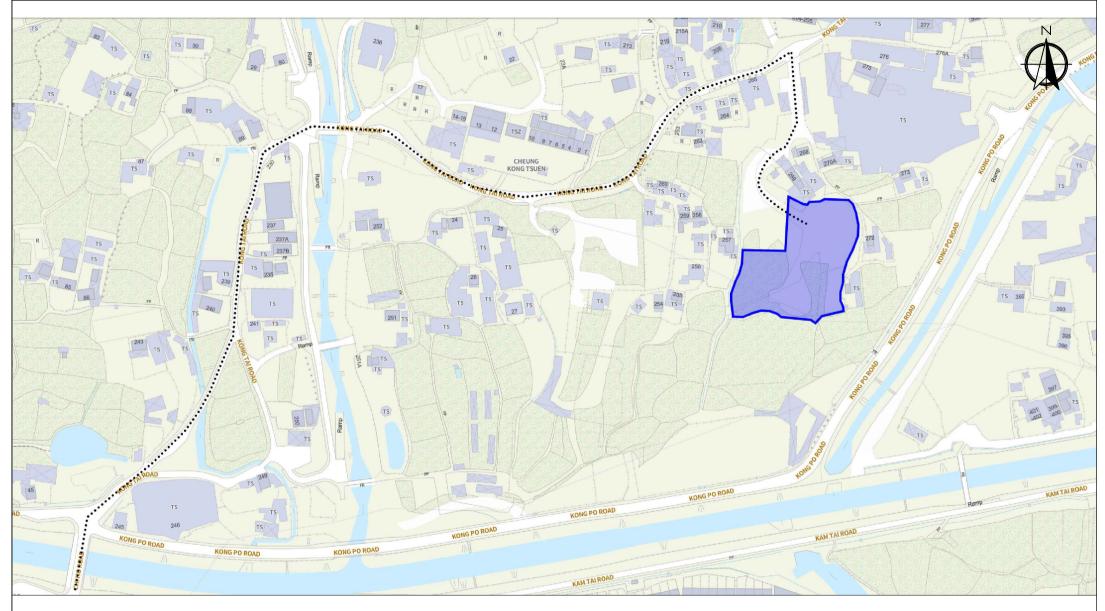
SCALE

1:750

@A4

For Identification	Only
--------------------	------

Drawing No.:





Scale: Undefined @A4

Captured from map.gov.hk on 30th December 2024

Appendix 3

Location: D.D. 109 Lot 1325 (Part), D.D. 109 Lot 1349 (Part)

Existing Vehicular
Access

OZP: S/YL-KTN/11
District: Kam Tin North
Zoning: Agriculture

Project:

Proposed Temporary Warehouse (excluding Dangerous Goods Godown) with Ancillary Facilities for a Period of 3 Years and Associated Filling of Land

Width of Kong Tai Road: 3-5m (About)

Map Legend:

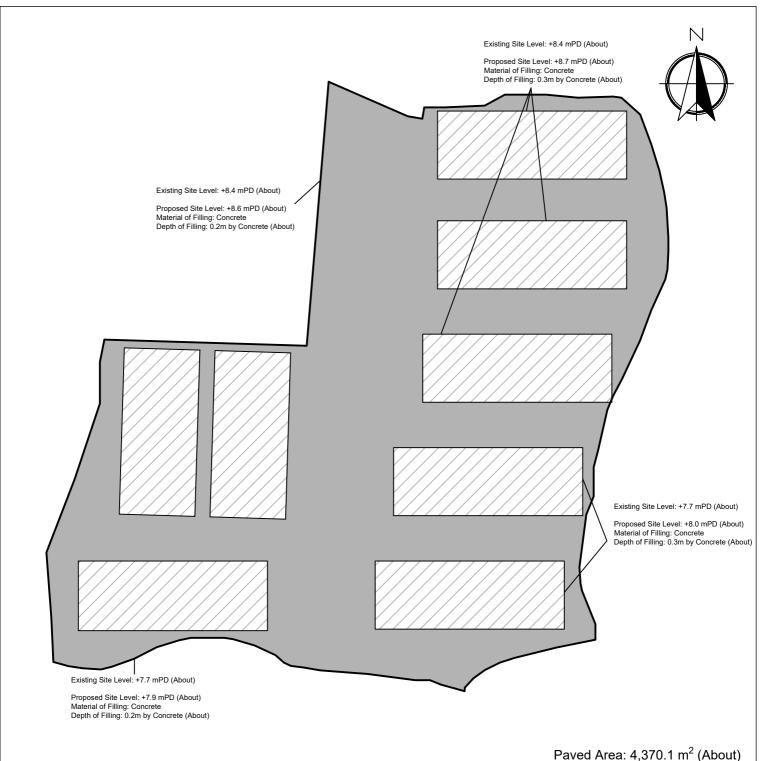
•••• Road Path

Site Boundary

Drawing No.: 3-01

For Identification Only

Date: 30/12/2024



Legend:

Paved Area 平整範圍

Appendix 4

Location: DD 109 Lot 1325 (Part) DD 109 Lot 1349 (Part)

OZP: S/YL-KTN/11 District: Kam Tin North Zoning: Agriculture

Date: 28 December 2024

Paved Area 平整位置圖

擬議臨時貨倉 (危險品倉庫除外)連附屬 設施(為期3年)及相關填土工程

Proposed Temporary Warehouse (excluding Dangerous Goods Godown) with Ancillary **Facilities**

for a Period of 3 Years and Associated Filling of Land

SCALE

1:500

@A4

For Identification Only

Drawing No.: 4-01