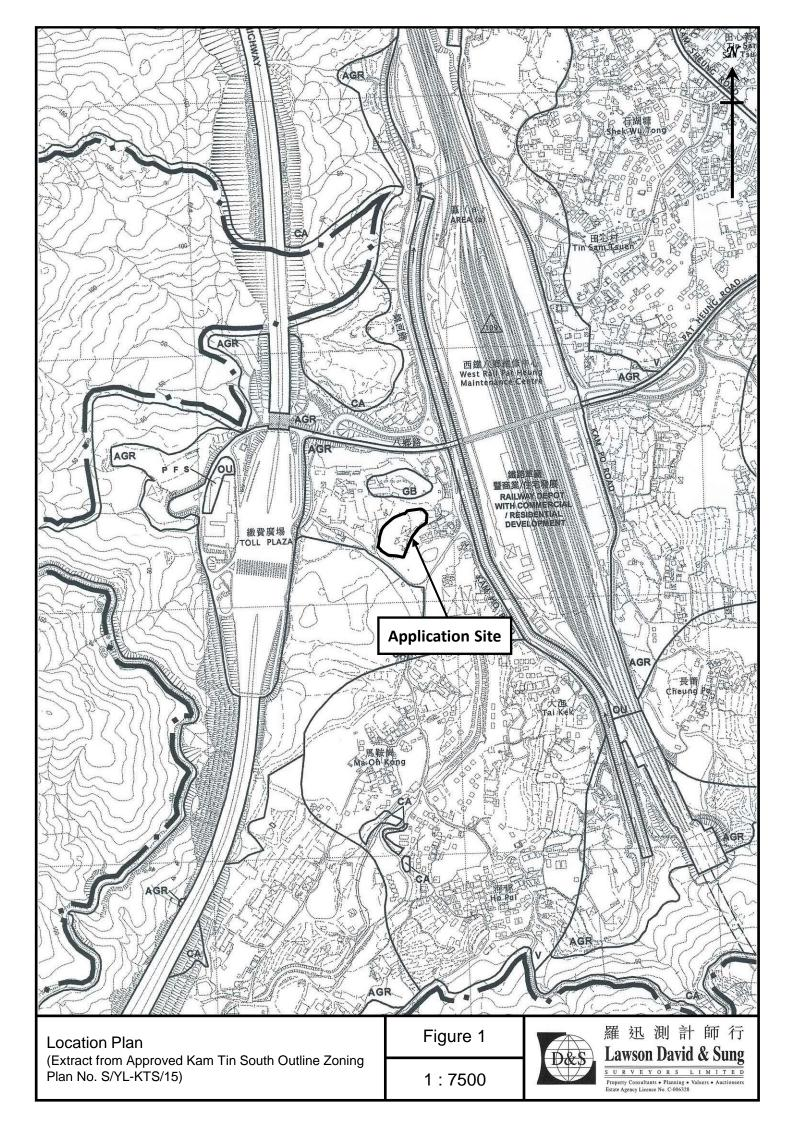
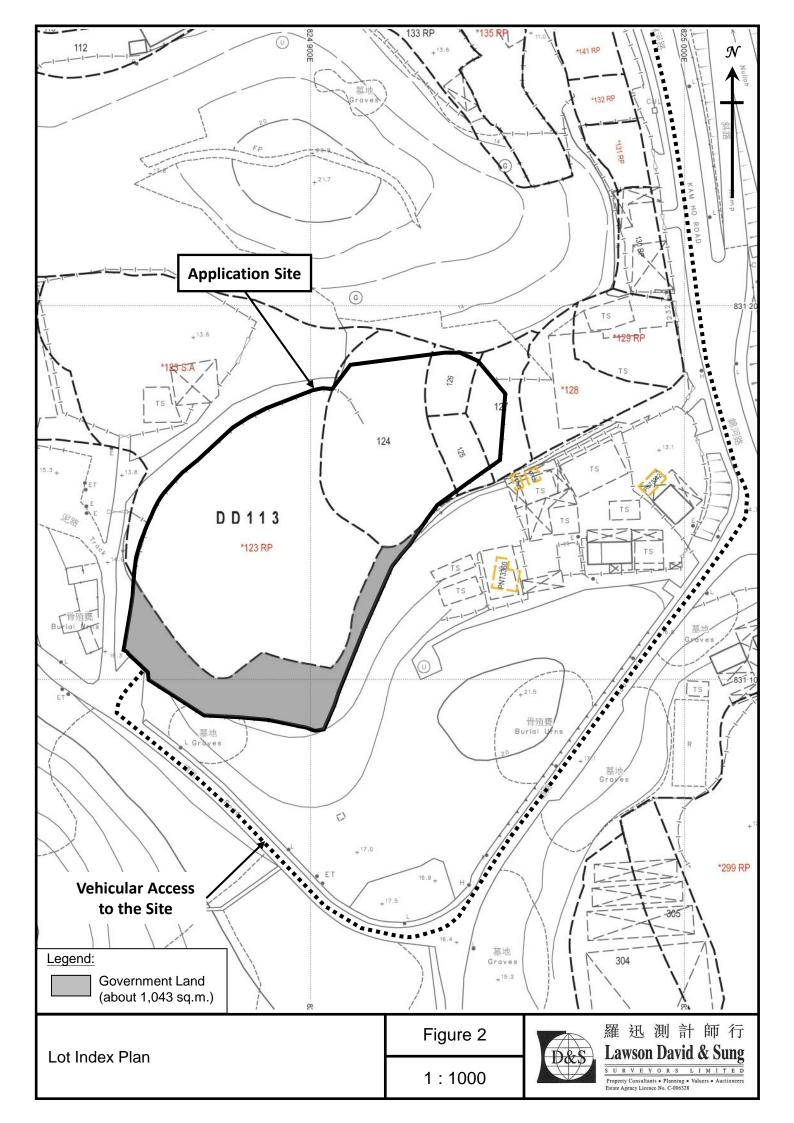
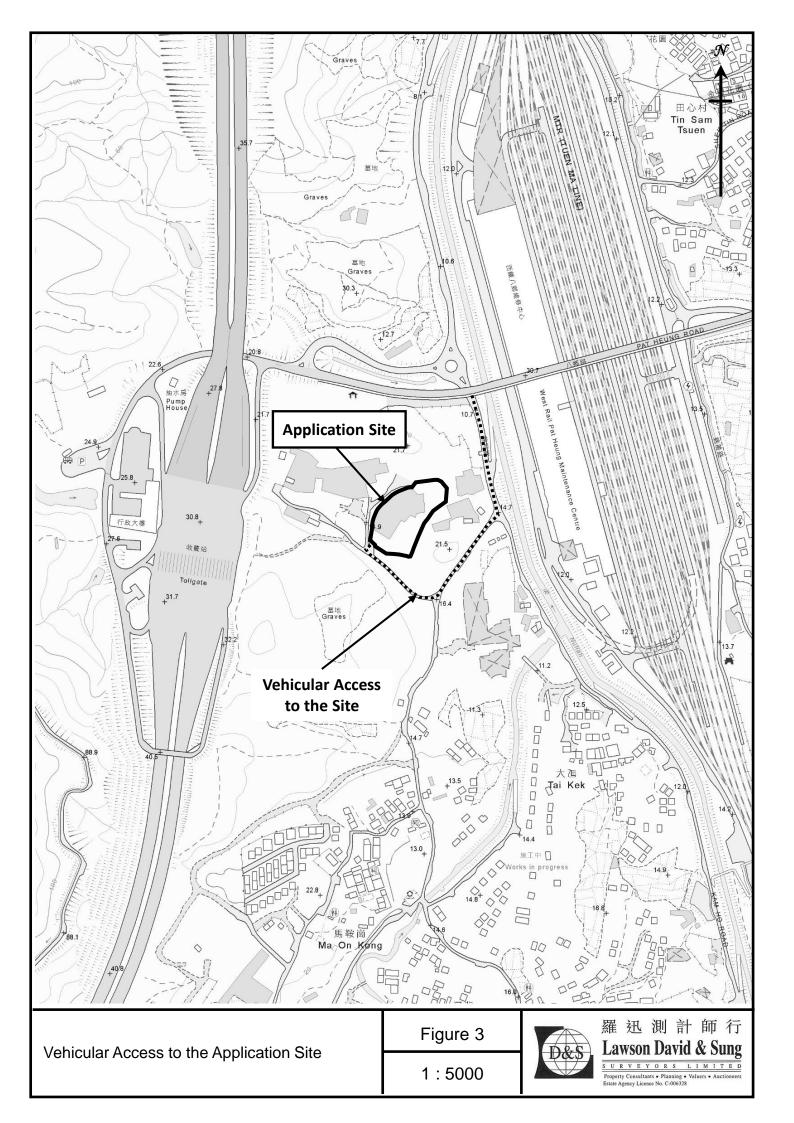
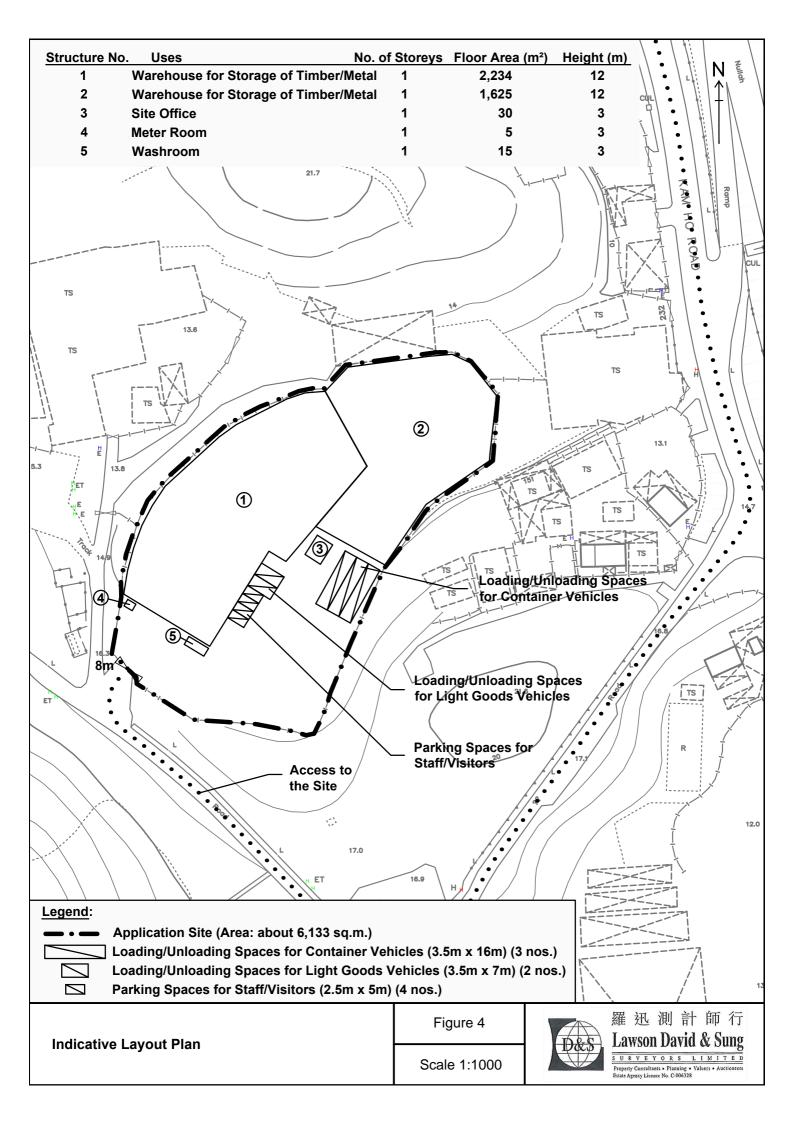
## Figures

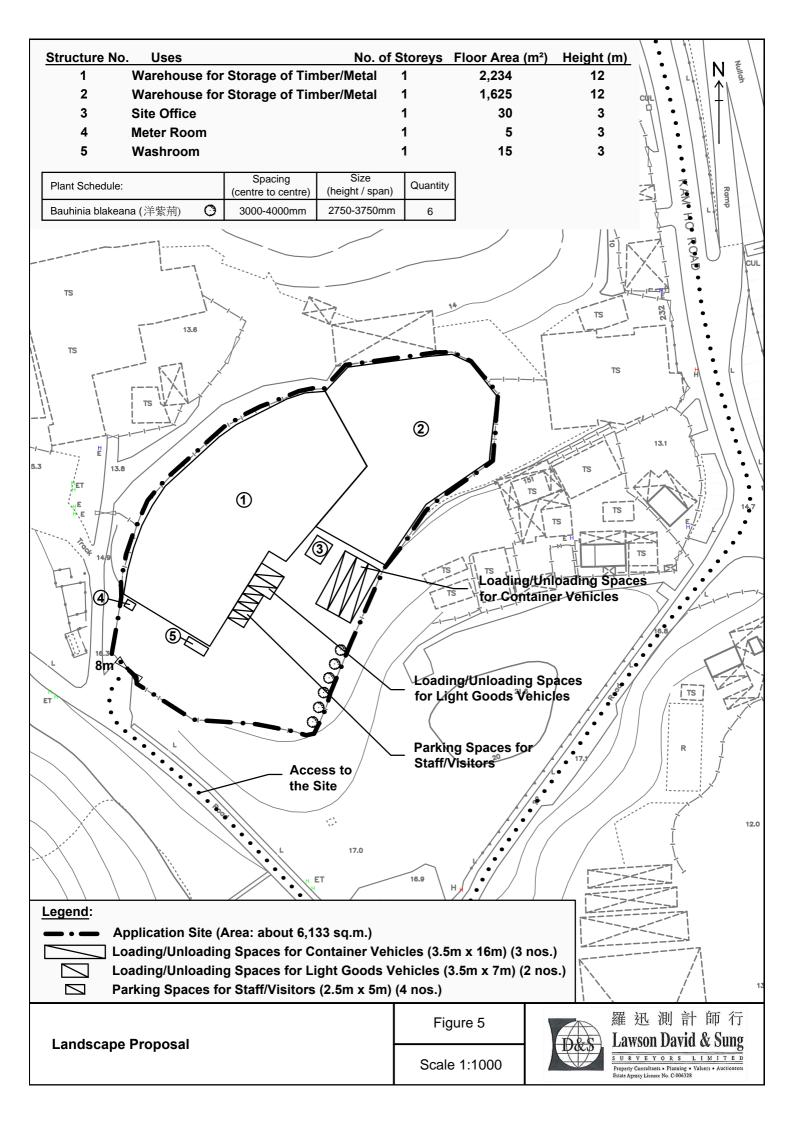
- Figure 1 Location Plan
- Figure 2 Lot Index Plan
- Figure 3 Vehicular Access to the Site
- Figure 4 Indicative Layout Plan
- Figure 5 Landscape Plan
- Figure 6 Land Filling Plan

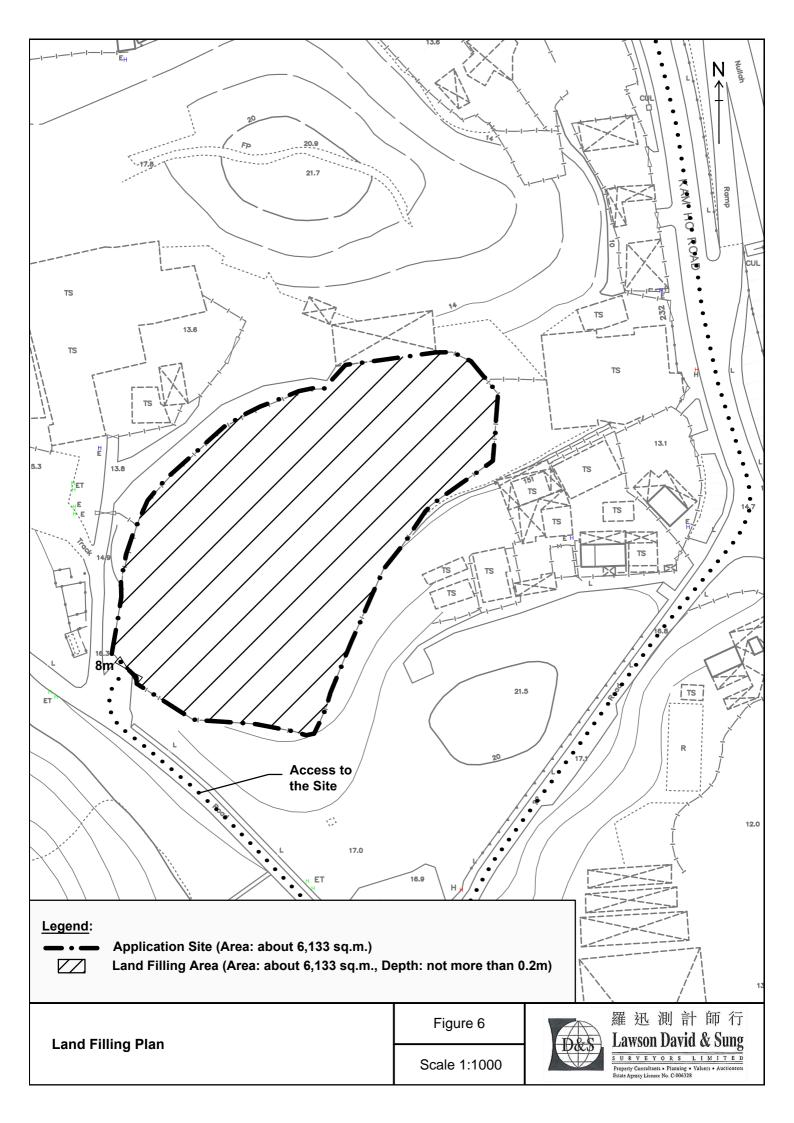












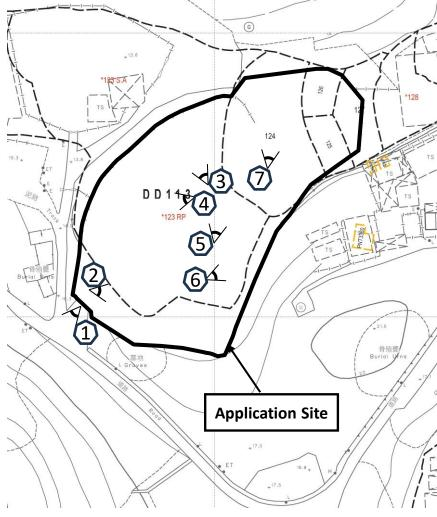
## Site Photos

















- ✓ Viewpoint of the Photo
- 1 Photo No.



Existing Condition of the Application Site

Site Photos

